WORKING ACROSS BORDERS AND REGIONS IN AFRICA: INSIGHT INTO ISSUES AND CHALLENGES UZOCHUKWU G. O. OKAFOR SURVEYOR-GENERAL NAMIBIA

# Collaborating Across Borders

Overcoming Political Differences

Shared Vision





After UN-GGIM


### Absence cross border collaboration ????





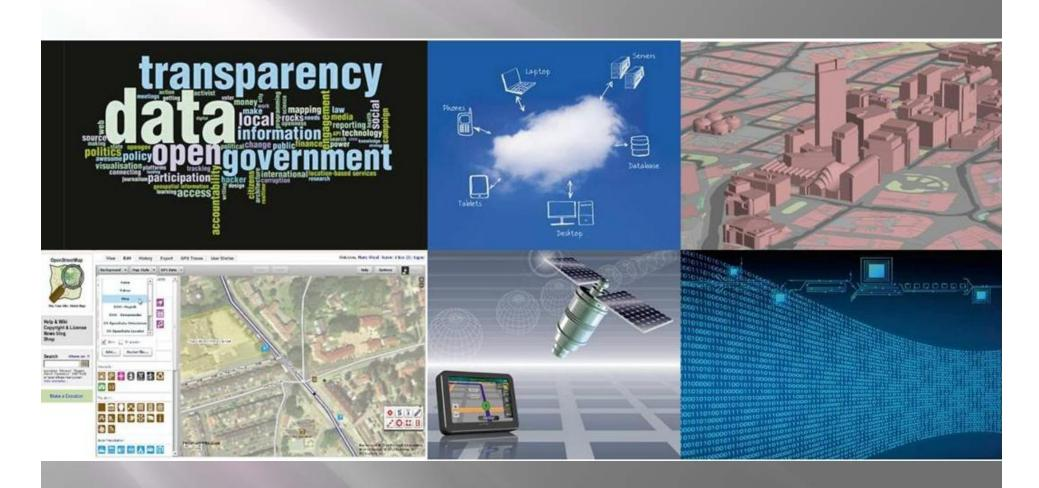


# Militants on Borders



UN-GGIM 3<sup>RD</sup> HIGH LEVEL FORUM BEIJING, CHINA U.G.O. OKAFOR

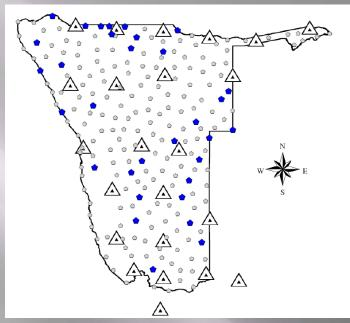
#### BORATION ACROSS AFRICA HAS OTHER CHALLENGES



After UN-GGIM

### edernization of Namibian Geodetic Network.





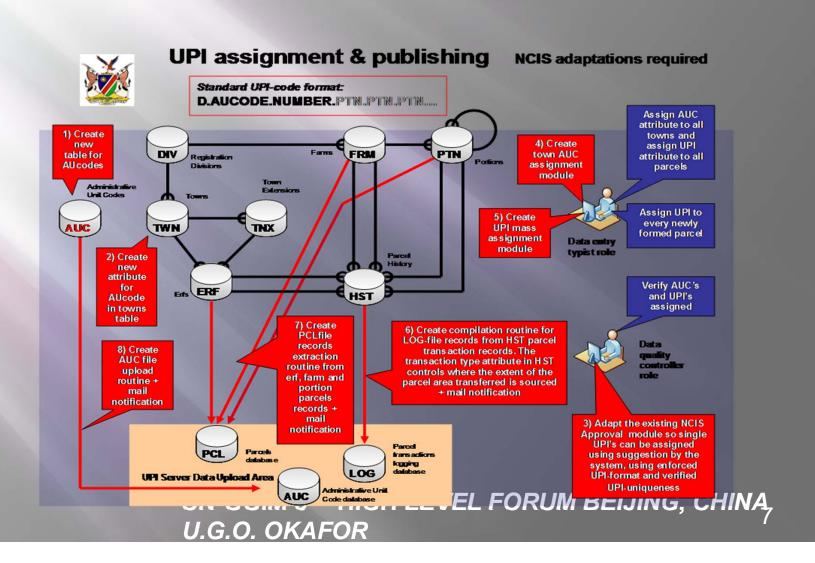


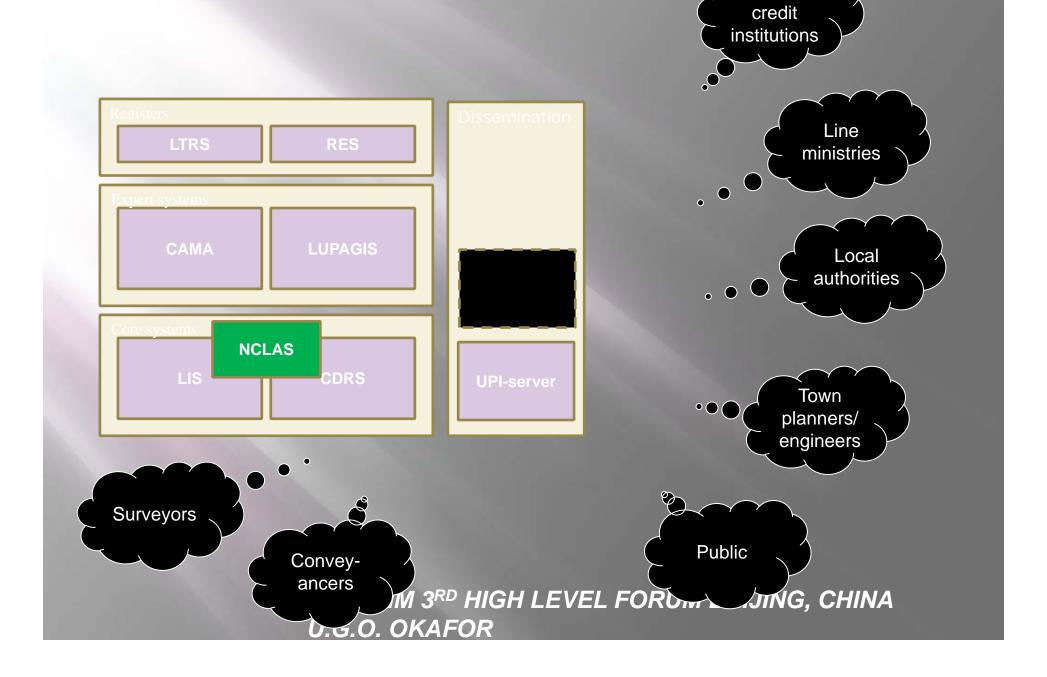




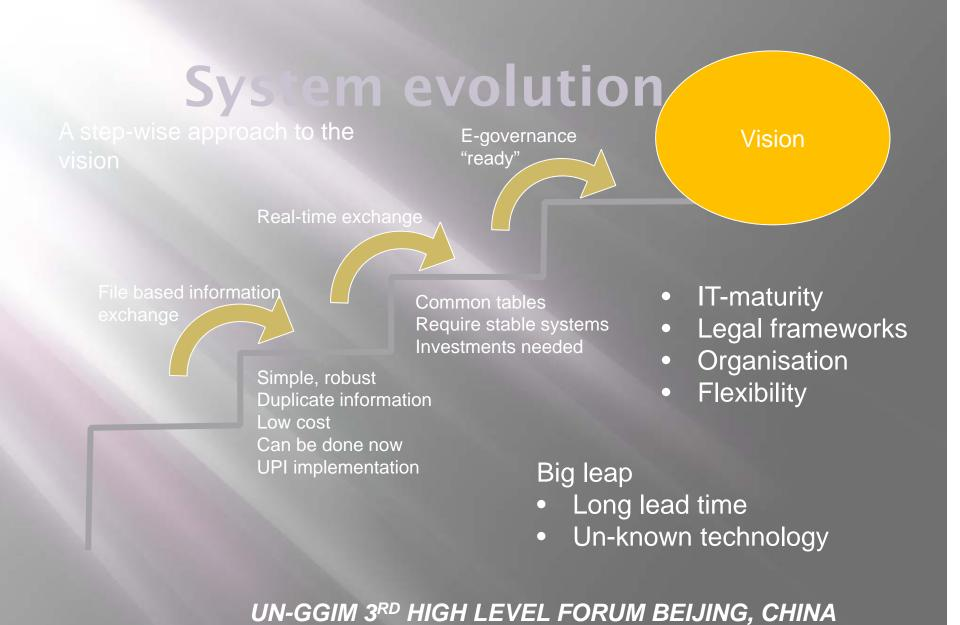
UN-GGIM J Namib Desert TOROW BEIJING, CHINA U.G.O. OKAFOR

# Unique Parcel Identifier





Banks,



U.G.O. OKAFOR

# NAMIBIA NSDI POLICY

#### General Policies

- Production of new datasets should be cleared with NSDI Clearing house
- All data produced with public funds to be certified for general public access
- Publish all existing NSDI data and new initiatives

#### General Policies...

- Transparency of practices and procedures to be ensured
- Spatial data producers to remain independent of political and institutional influences
- Free Open Source software recommended in case of comparative advantage

#### Standards

- NSDI Committee to propose standards in all domains
- Namibia to adopt ISO standards
- Minimum data quality set out must be complied with

Can Africa afford to continue to bury its head in the sand and pretend that African Integration is on course



### Conclusion

Africa can only fulfil its potential when it unshackles itself of political inertia and embraces geospatial tools and policies anchored on a common framework and internationally accepted standards